

Agenda

- Plan Overview
 - Existing Conditions
 - Opportunities
 - Guiding Principles
 - Proposed Cycling Network (short, medium and long-term)
- Bike BC: Grant Opportunity
- Discussion



Vision & Guiding Principles: Master Transportation Plan Supported by Community



VISION

The City of Courtenay supports a transportation network that **prioritizes connectivity and access to daily destinations** and, through a balanced approach to transportation planning, **provides everyone** with safe choices in their mode of transportation.

- Design streets to be complete and support all modes.
- Make walking, cycling and transit more attractive.
- Increase accessibility for people of all ages and abilities.
- Support planned growth and increasing travel demands.
- Recognize safety, mobility, accessibility and affordability in identifying transportation improvements and evaluating alternatives.
- **Defer the need for major infrastructure** through land-use, investment in non-auto modes of transportation, and maximization of existing infrastructure.
- Ensure that the **transportation investments support other goals** (i.e. land use, recreational, social, environmental and economic).







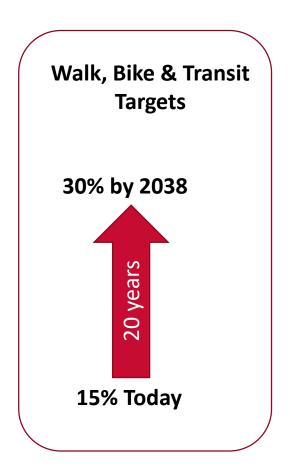
Supporting Policies

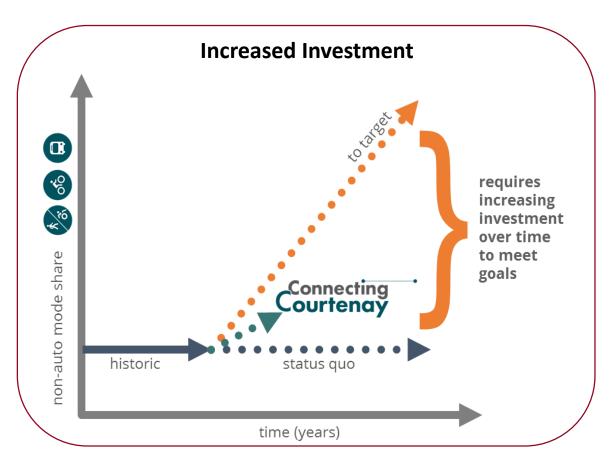
- OCP
- Subdivision and Development Servicing Bylaw
- Comox Valley Regional Growth Strategy
- Comox Valley Cycling Plan
- Comox Valley Sustainability Strategy



Sustainable Mode Share Targets (OCP)





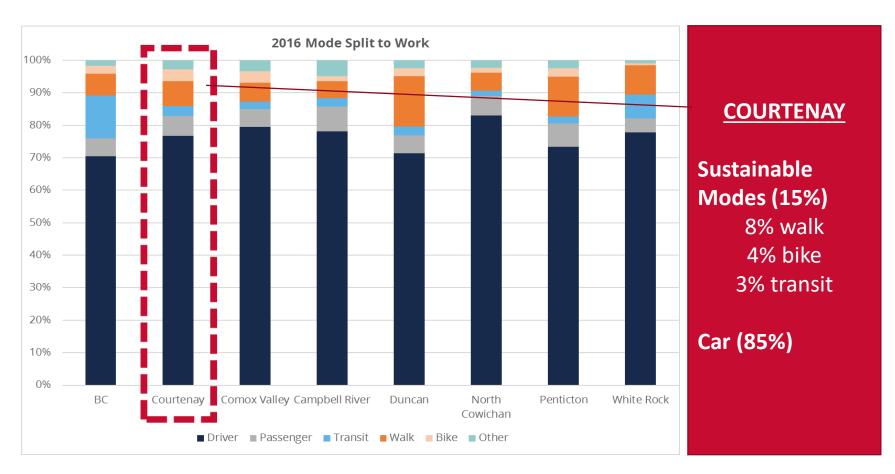






Mode Share Comparisons









Full Network





Guiding Principles

- Build on existing momentum
- Create new spines that connect key destinations and focus on safety and comfort for all ages and abilities
- Supplement the spine routes with a network that used local street bikeways and existing and planned trails to access a broader area
- Ensure new roadways provide for all modes

Identify where, when, and how the City can invest in the development of a comfortable cycling network





Bike BC Program

Grant Opportunity

Financial assistance

- New infrastructure and upgrade projects that are <u>part of an</u> <u>adopted cycling network plan</u>
- Accelerates the development of cycling infrastructure
- Cycling for transportation purposes

To encourage healthy living and to help address climate change, the Province of B.C. is cost-sharing cycling infrastructure projects with local governments



Projects for the 2019 Intake

Initial Project Estimates:

- Fitzgerald Avenue Expansion\$310,000
- Hobson Neighborhood Connector
 \$150,000

^{*} This preliminary estimate is a 'Class D' type estimate (order of magnitude) which uses simplified methods of estimate preparation, consistent with methods used for the Transportation Master





Staff Recommendation

That Council adopt the Cycling Network Plan, and authorize the application for grant funding for two cycling network projects through the Provincial Government's BikeBC Program.

OR

That Council not adopt the Cycling Network Plan portion of Courtenay's Master Transportation Plan as presented, and proceed with the finalization of the Master Transportation Plan.





Projects for the 2019 Intake

Initial Project Estimates:

- Fitzgerald Avenue Expansion\$310,000
- Hobson Neighborhood Connector
 \$150,000

^{*} This preliminary estimate is a 'Class D' type estimate (order of magnitude) which uses simplified methods of estimate preparation, consistent with methods used for the Transportation Master

